By: Corey Hanson, Water Quality Coordinator

For: June 14th, 2007 RLWD Board Mtg.

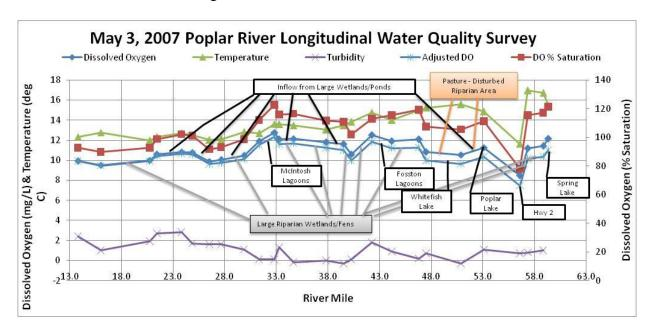
Tile Drainage Study

An Onset HOBO water level logger was installed in the Hill River downstream of the Bachand tile drainage systems. Discharge from the Bachand Tile drainage site can be compared with the hydrograph from the hill River to see if tile drainage has an effect on the length of time that the river remains at a high (bank full) stage.




Clearwater River Dissolved Oxygen and Fecal Coliform TMDL

I completed a longitudinal water quality survey of the Poplar River on May 3rd. Field water quality measurements (dissolved oxygen, conductivity, pH, temperature, and turbidity) were collected at each crossing (27 sites) within the impaired reach. This revealed "dissolved oxygen sinks" where something is causing DO levels to decrease. This survey will be repeated on the Clearwater River and the Poplar River later in the summer. Although the first year's monitoring will focus on verification of the impairment, these longitudinal surveys will help identify areas that need additional monitoring and stressor identification.



Equipment installation for continuous monitoring began this month. All of the Clearwater River monitoring equipment was installed by the end of May. There is an In-Situ TROLL 9000 in County Ditch #57 by Plummer that is collecting dissolved oxygen, pH, conductivity, temperature, and water level measurements once every hour. Two more of these TROLL 9000s are installed at stream gauging sites #21 and 37 on the Clearwater River. A Eureka Midge dissolved oxygen and temperature logger is installed at the Plummer USGS gauging site. Four more Eureka Midges and five Onset HOBO Water Level Loggers will be installed in June on the Poplar River, Lost River, and Silver Creek.





An invoice for the first round of reimbursement was submitted to the MPCA Project Manager. I met with Lisa Scheirer and Bruce Paakh of the MPCA to review and approve monitoring sites. Project and station establishment forms were completed by the STORET metadata submittal deadline. E-coli monitoring for this study will begin in June, continue through October this year and then resume for April and May of 2008. There will be two E. coli monitoring sites on each impaired reach (Clearwater River, Silver Creek, and the Lost River).





Thief River Watershed Sediment Investigation

Kristin Fritz began working at Agassiz NWR in May. She will be a student intern for the Thief River Sediment Investigation and Red Lake River Erosion Assessment as well as a volunteer at Agassiz National Wildlife Refuge this summer and fall. I spent some time training her for water quality monitoring at the Agassiz NWR sites and other sites near the refuge. She has also helped with equipment installations.

All of the Eureka Manta continuous water quality monitoring equipment (9 units) for this study has been installed. There are still some water level loggers left to be installed in early June.

Eureka Manta logging sondes will be collecting dissolved oxygen, pH, temperature, specific conductivity, turbidity, and water level measurements once every half hour at four sites on the Agassiz NWR and five sites at other locations within the watershed. A continuous record of barometric pressure will be collected from a logger installed at the Agassiz NWR headquarters. This record will be used to improve the accuracy of continuous water level records in the area. Samples were collected at all the monitoring sites in May by Marshall County and the RLWD. The deployed Eureka Manta multi-probes were calibrated after being installed for two weeks. Most of the equipment calibrations will be conducted be collecting the sondes and calibrating them in the office/lab (stable environment), so I am very much looking forward to having an actual lab in the new office.

















I met with Pete Fastner (St. Paul office) and Jim Courneya (Detroit Lakes office) of the MCPA to discuss the projects work plan requirements, budgeting, and reporting requirements. Project and station establishment forms were completed by the STORET metadata submittal deadline.

Red Lake River Rendezvous

There have been three geocaches placed for the RLR Rendezvous. They are in St. Hilaire, Red Lake Falls (Sportsman's Park), and Fisher. I will be responsible for maintaining two of them and Rob Lacoursiere will maintain the St. Hilaire cache. The trip began at the end of May. I will canoe and document erosion sites on June 1st, 8th, 9th, and 10th. A birch bark canoe (pictured), along with several other prizes, will be raffled off to raise money for the Red Lake River Corridor Enhancement Project. Photos, blogs, and other details



from the trip can be found on the RLRCE website (www.redlakerivercorridor.org).

I will be keeping a record of severe erosion sites along each reach I canoe. I will photograph the sites and mark their location with a GPS unit. Photos and waypoints can be matched using synchronized time stamps.

May Meetings and Events

- ❖ May 10th Red Lake River Corridor Enhancement 6:30 @ East Grand Forks Public Library
- ❖ May 14th Meeting with Pete Fastner and Jim Courneya of the MPCA to discuss the Thief River Watershed Sediment Investigation.
- ❖ May 21st Meeting with Lisa Schierer and Bruce Paakh of the MPCA to review Clearwater River Dissolved Oxygen and Fecal Coliform TMDL study monitoring sites.
- ❖ May 25th Red River Basin Monitoring Advisory Committee Canceled
- ❖ May 28th through June 10th Red Lake River Rendezvous 40th Anniversary Canoe/Kayak Expedition

Future Meetings/Events

- ❖ June 5th Pennington County Water Resources Advisory Committee meeting 9 AM, Penn. SWCD conference room
- ❖ June 6th Red River Basin Commission Tour I will be presenting on the tile drainage water quality study
- ❖ June 14th Red Lake River Corridor Enhancement Joint Powers Group 6:30 PM at the Fisher School
- ❖ June 25th Red River Basin Water Quality Team Thief River Falls
- ❖ July 23rd Red River Basin Water Quality Team Moorhead
- ❖ July 31st Final reports due for ditch inventory and project 60E BWSR Challenge Grant projects
- ❖ August 1st Thief River Watershed Sediment Investigation semi-annual report is due.
- ❖ August 8th Marshall County WRAC
- ❖ August 13th Pennington County Water Resources Advisory Committee
- ❖ August 27th Red River Basin Water Quality Team Thief River Falls
- ❖ September 24th Red River Basin Water Quality Team − Moorhead
- ❖ October 10th Marshall County WRAC
- ❖ October 22nd Red River Basin Water Quality Team Thief River Falls
- ❖ November 26th Red River Basin Water Quality Team Moorhead

Other Notes

• The first round of our long-term monitoring program began in late April but was completed in early May.